



### WP 5 Freshwater from the land (introduction)

#### **AWAKE2 Progress Meeting**

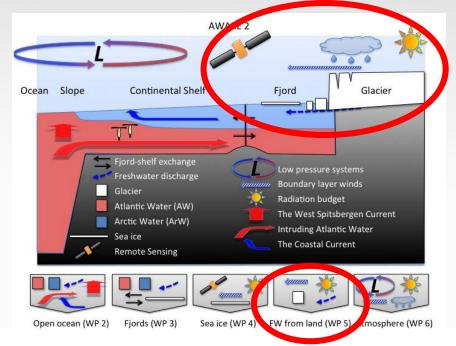
Sopot, 29th September, 2014







- To identify main features of the Hornsund hydro-glaciological basin and functioning of its drainage systems.
- To define the key factors of tidewater glaciers dynamics and calving intensity
- To estimate the total freshwater supply to the Hornsund from glaciers and unglaciated catchments as a model example for other Arctic fiords.





Task 5.1. Detailed mapping and evaluation of features of the current state and main features of glaciated and unglaciated catchments within the Hornsund hydro-glaciological basin

Task 5.2. Studies of factors and regimes of outflow from specific terrestrial sources i.e. partly glaciated and unglaciated catchments

Task 5.3. Building of conceptual and semi-quantitative model of water drainage system and discharge from tidewater glaciers emptying into Hornsund fiord

Task 5.4. Identification of key factors of the tidewater glacier's dynamics and calving intensity to the fiord

Task 5.5. Elaboration of the total water budget of the Hornsund hydroglaciological basin including surface mass balance and icebergs production by tidewater glaciers

#### Project plans presented on KoM May 2013:



Task 5.3.

- Collection of radar profiles along centerline of glaciers in Hornsund area for studies on hydrothermal conditions (done, RES on Hansbreen, Storbreen, Flatbreen, Hornbreen, Hambergbreen, Recherchebreen, c. 250 km of profiles in total).
- Processing archive radio echo-sounding data with respect to hydrothermal composition and bed properties (done, see next part of presentation).
- Recognition/interpretation of basal and englacial drainage conditions of glaciers and possibility of drainage within soft sediments underneath glaciers basing on radar profiles (subglacial drainage modeled, recognition of soft sediments questionable).
- Study of subglacial and englacial water storage (in progress).
- Development of model of hydrothermal evolution and functioning of hydroglaciological system (done).

#### Project plans presented on KoM May 2013:



#### Task 5.4.

 Collection of new data on glacier front position changes (interannual, seasonal and short-term) from remote sensing, time lapse cameras, panoramic radar and laser distance meter (partly done, and progress in analysis).

 Collection of ice cliffs geometry and glacier velocity data from features tracking method and DGPS measurements (continuosly performer, new Hornsund glaciers included – Storbreen, Hornbreen).

•Continuous monitoring of frontal velocity and combining with periodical changes of hydro-glaciological conditions and subglacial water pressure (ongoing record and progress in analysis).

•Records of unsynchronized movement of particular parts of the glacier front (partly done).

•Definition the time of appearance of maximum and minimum seasonal cliff extend basing on permanent monitoring of the cliff position (partly done).

#### Project plans presented on KoM May 2013:



#### Task 5.5.

•Data collection and processing on superficial mass balance of Hornsund glaciers and estimation of glacier mass balance over entire basin (partly done, in progress).

• Mass balance recalculation in respect to internal accumulation by subsurface refreezing (temperature string implemented, waiting for data).

• New estimation of icebergs volume charging Hornsund due to glacier calving processes (estimation will be completed for time period 2010-2015).

•Quantification of total freshwater outflow from tidewater glacier including icebergs flux and expected trends for future (calculation possible after collection of detailed mass balance/calving data).





Task 5.3. Building of conceptual and semi-quantitative model of water drainage system and discharge from tidewater glaciers emptying into Hornsund fiord

# Hydrothermal state and evolution on Svalbard glaciers

Mariusz Grabiec<sup>1</sup>, Jacek Jania<sup>1</sup>, Dariusz Ignatiuk<sup>1</sup>, Tomasz Budzik<sup>1</sup>, Piotr Głowacki<sup>2</sup>, Dariusz Puczko<sup>3, 2</sup>

<sup>1</sup> Faculty of Earth Sciences University of Silesia

<sup>2</sup> Institute of Geophysics Polish Academy of Sciences

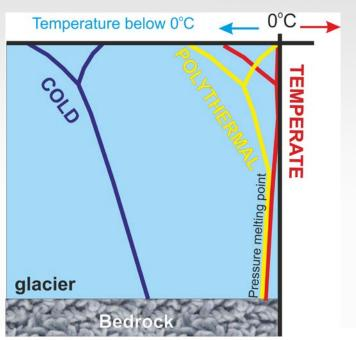
<sup>3</sup> Institute of Biochemistry and Biophysics Polish Academy of Sciences



## Introduction

norway


The hydrothermal structure is result of the heat balance of glacier determined by internal and external factors influencing heat exchange process by conduction, convection and latent heat of fusion (Paterson 1994).



#### Thermal types of glaciers



## Thermal types in Svalbard glaciers

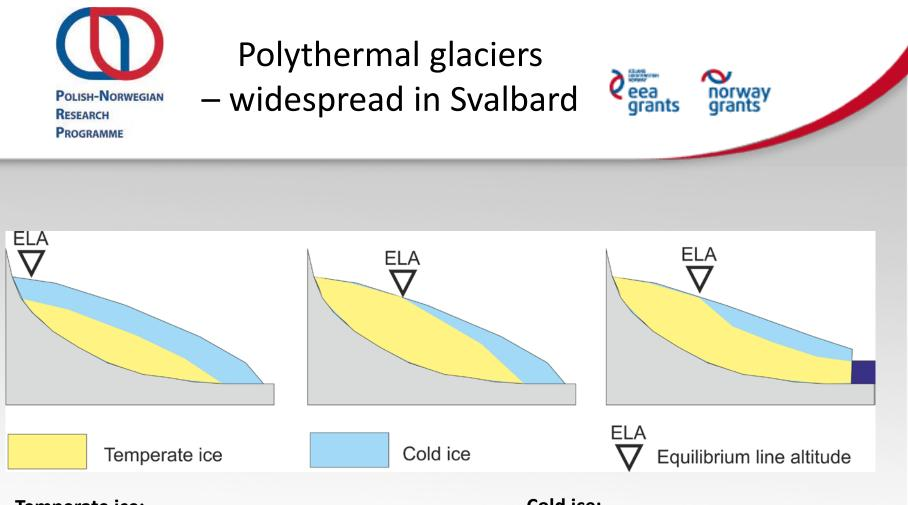


#### Cold (or almost cold) glaciers:

Scott Turnerbreen (Hodgkins 1997), Austre Broggerbreen (Björnsson et al., 1996, Stuart et al., 2003), Tellbreen (Bælum and Benn, 2011), Longyearbreen, Larsbreen (Etzelmüller et al. 2000)

#### Quasi-temperate glacier:

Erikbreen (Hodgkins 1997)



#### Temperate ice:

- Pressure melting point temperature
- Water content up to 9% (Macheret and Glazovsky 2000)
- Water permeable

#### Cold ice:

- Temperature far below 0°C
- Dry (almost no water)
- Water impermeable prevailing supraglacial runoff



## Motivation



Changes in the hydrothermal structure influence glacier dynamics, hydrological properties, intensity of erosion and geomorphological processes (Pettersson et al. 2003).

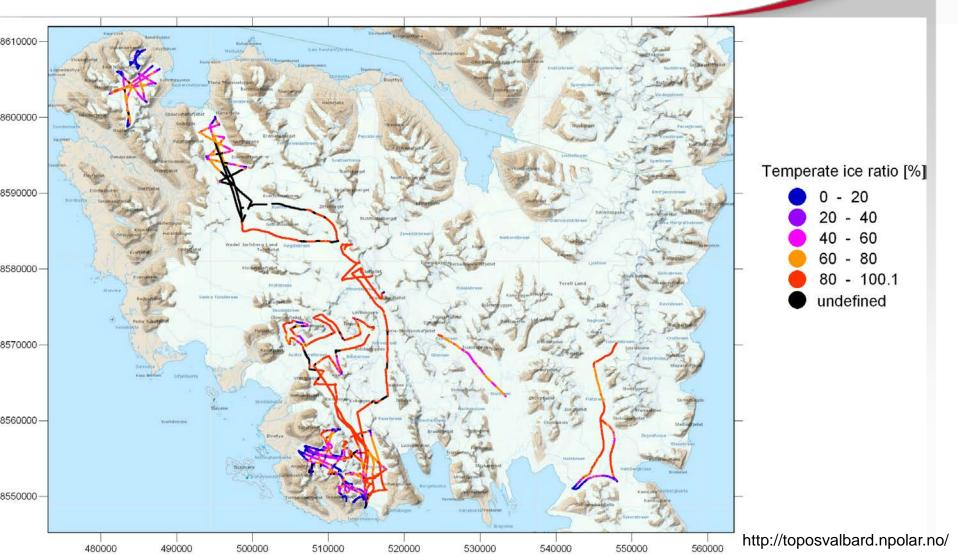
## Objectives



- Identification of present hydrothermal state of glaciers on Wedel Jarlsberg Land and Torell Land
- Determination of key factors influencing thermal evolution of glaciers, and features of glaciers conditioning their thermal sensitivity
- Determine whether the Svalbard glaciers are in thermal equilibrium with the present climate and adaptation time

Deep radio echo-soundings 2008-2014 by University of Silesia and Institute of Geophysics PAS Reported in: Navarro F.J., Martin-Espanol A., Lapazaran J.J., Grabiec M., Otero J., Vasilenko

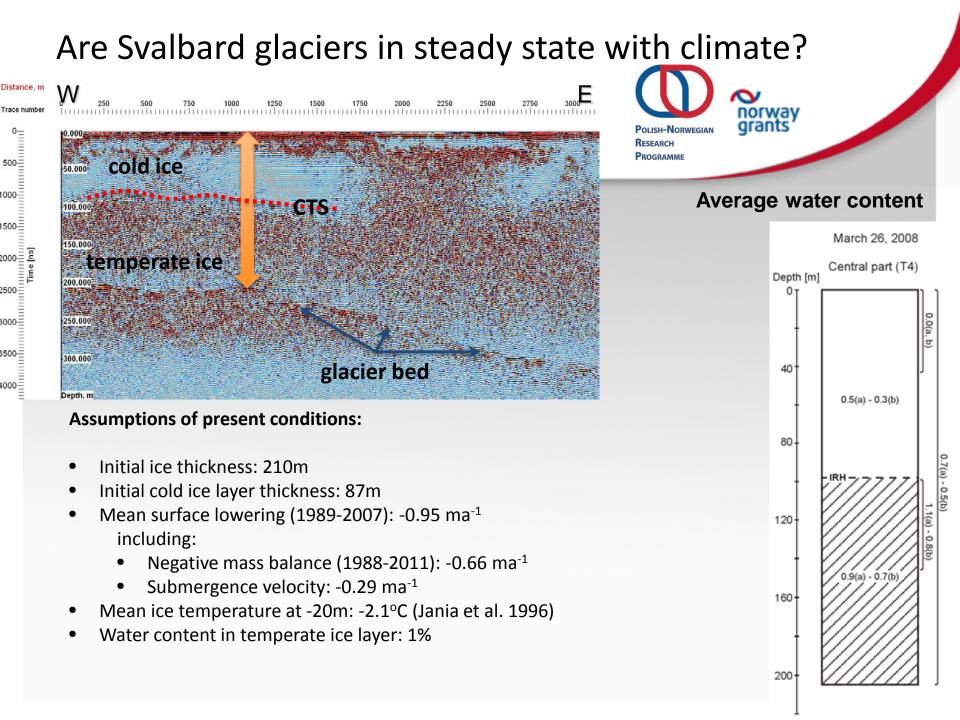
E.V., Puczko D. (2014): Ice volume estimates from ground penetrating radar surveys, Wedel Jarlsberg Land glaciers, Svalbard. *Arctic Antarctic and Alpine Research*.



norway grants

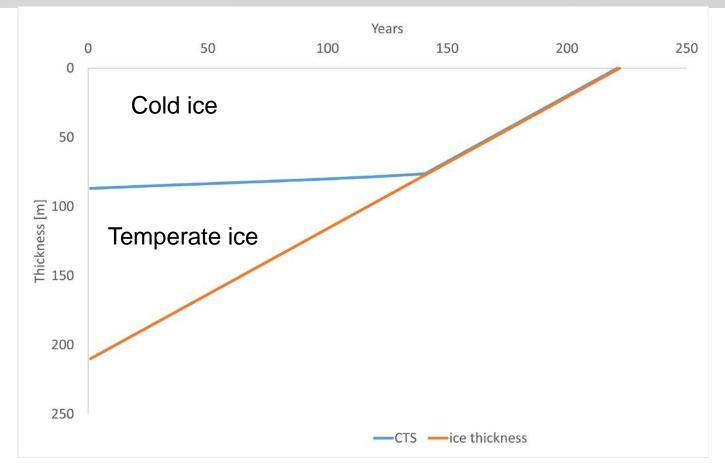
POLISH-NORWEGIAN RESEARCH

PROGRAMME



# Are Svalbard glaciers in steady state with climate?

#### Simulation of ice thickness and hydrothermal evolution Hansbreen

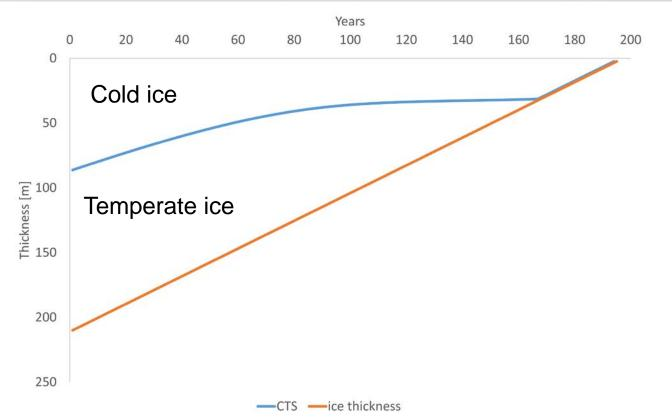


#### Are Svalbard glaciers in steady state with climate?

#### Assumptions of warming conditions:

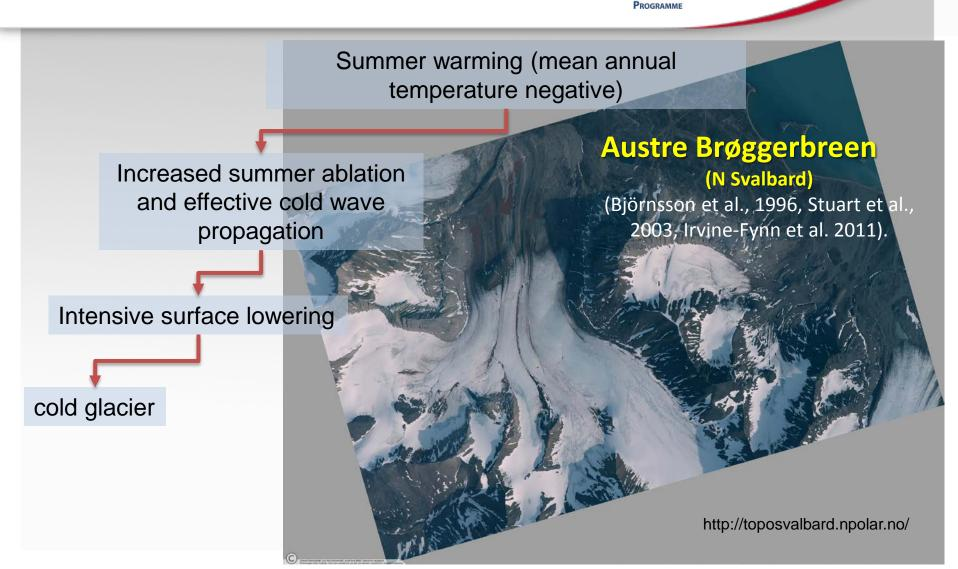
- Ice thickness: 210m
- Initial cold ice layer thickness: 87m
- Mean surface lowering: -1.08 ma<sup>-1</sup> including:
  - Negative mass balance (-20%): -0.78 ma<sup>-1</sup>
  - Submergence velocity: -0.29 ma<sup>-1</sup> (no change)
- Mean ice temperature at -20m (+1°C): -1°C
- Water content in temperate ice layer (+1%): 2%

Simulation of ice thickness and hydrothermal evolution Hansbreen under warming





Thermal structure evolution in polythermal glaciers on Svalbard under warming conditions



#### Conclusions



- Polithermal glaciers are the most frequent on Wedel Jarlsberg Land and Torell Land. Polythermal zones occur on 57.8% length of RES profiles, whereas temperate zone is present on 22.7% and cold zone on 6.6% of profiles length. Studied glaciers represent all spectrum of polithermal structure of cold/temperate ratio from 99-1% (Ariebreen), to 1-99% (Amundsenisen).
- Changes of hydrothermal regime on Svalbard glaciers tends to increase of cold ice part in glacier composition.
- Adaptation of glacier thermal structure to warming climate results in gradual moving CTS towards glacier surface, however the CTS shift is slower than surface lowering effect.
- According to simulation of thermal conditions on Hansbreen the thermal state is close to steady state with recent climate, mass balance and dynamics. (CTS shift c. 7 m 100a<sup>-1</sup>).

#### **Bibliography:**



Bælum K. and Benn D. 2011: Thermal structure and drainage system of a small glacier (Tellbreen, Svalbard), investigated by ground penetrating radar. Cryosphere 5, 139-149.

Björnsson H. et al., 1996: The thermal tegime of sub-polar glaciers mapped by multi-frequency radio-echo soundings. Journal of Glaciology 42, 23-32.

Etzelmüller B. et al. 2000: Glacial characteristics and sediment transfer system of Longyearbreen and Larsbreen, western Spitsbergen. Nor. Geogr. Tidsskr. 54, 157-168.

Gusmeroli A. et al. 2012: Twenty years of cold surface layer thinning at Storglaciären sub-Arctic Sweden, 1989-2009. Journal of Glaciology 58(207), 3-10.

Hodgkins R., 1997: Glacier hydrology in Svalbard, Norwegian High Arctic. Quat. Sci. Rev. 16(9), 957-973.

Irvine-Fynn T.D.L., Hodson A.J., Moorman B.J., Vatne G., Hubbard A.L. 2011: Polythermal glacier hydrology: a review. Reviews of Geophysics 49, RG4002.

Jania J., et al. 1996: The thermal structure of Hansbreen, a tide water glacier in southern Spitsbergen, Svalbard, Polar Res., 15, 53–66,

Macheret Y.Ya. and Glazovsky A.F. 2000: Estimation of absolute water content in Spitsbergen glaciers from radar sounding data. Polar Research 19(2), 205-2016.

Navarro F.J., Martin-Espanol A., Lapazaran J.J., Grabiec M., Otero J., Vasilenko E.V., Puczko D. 2014: Ice volume estimates from ground penetrating radar surveys, Wedel Jarlsberg Land glaciers, Svalbard. Arctic Antarctic and Alpine Research.

Paterson W.S.B., 1994: The physics of glaciers. 3rd ed., Pergamon, Oxford, U.K., 480pp.

Pettersson R. et al., 2003: Cold surface layer thinning on Storglaciären, Sweden, observed by repeated ground penetrating radar surveys, J. Geophys. Res., 108(F1), 6004,

Pettersson R. et al. 2007: Spatial pattern and stability of the cold surface layer of Storglaciären, Sweden. Journal of Glaciology 53(180), 99-109.

Stuart G., et al., 2003: Characterization of englacial channels by ground-penetrating radar: An example from austre Brøggerbreen, Svalbard, J. Geophys. Res., 108(B11), 2525.









The project "Arctic climate system study of ocean, sea ice and glaciers interactions in Svalbard area" - AWAKE2 (Pol-Nor/198675/17/2013) is supported by the National Centre for Research and Development within the Polish-Norwegian Research Cooperation Programme

